
# **Hydrologic and Climate Assessment**

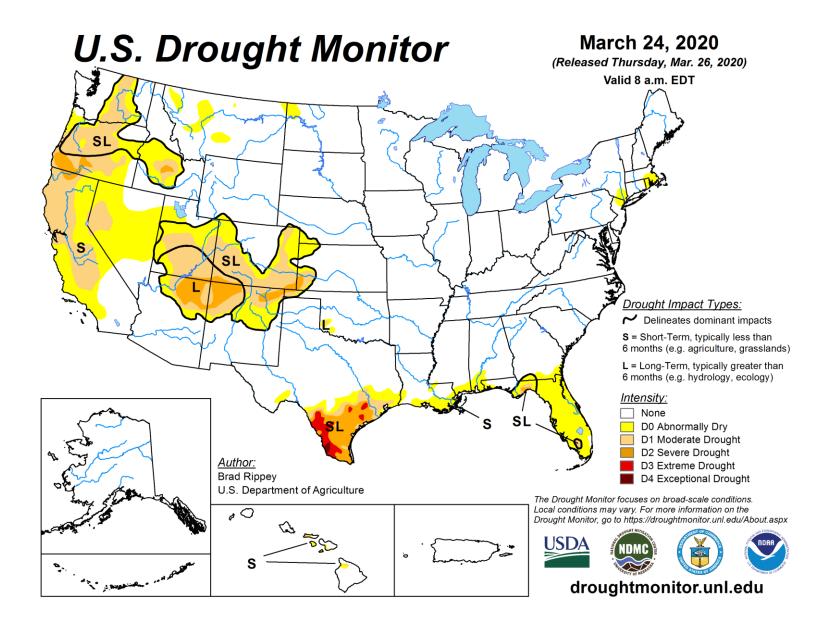
**April 1, 2020** 





Aaron B. Wilson STATE CLIMATE OFFICE OF OHIO (SCOO)

DEPARTMENT OF EXTENSION - CFAES
BYRD POLAR & CLIMATE RESEARCH CENTER
DEPARTMENT OF GEOGRAPHY

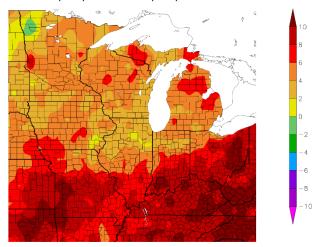




### Temperature Differences Compared to Average (1981-2010)

#### 7-Day

Departure from Normal Temperature (F) 3/25/2020 - 3/31/2020

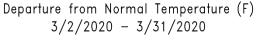


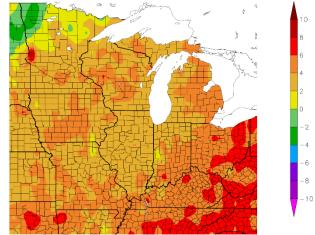
Generated 4/1/2020 at HPRCC using provisional data.

NOAA Regional Climate Centers



# THE OHIO STATE UNIVERSITY

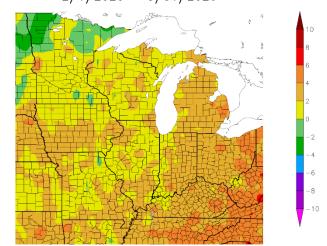




Generated 4/1/2020 at HPRCC using provisional data

NOAA Regional Climate Centers

#### Departure from Normal Temperature (F) 2/1/2020 - 3/31/2020

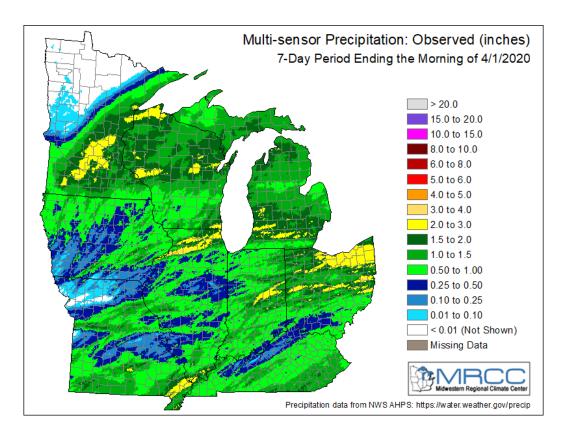


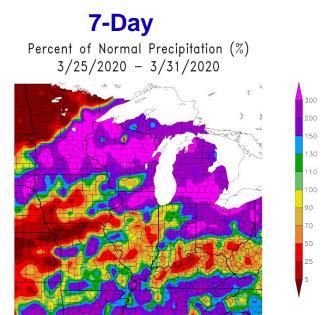
60-Day

30-Day

#### STATE CLIMATE OFFICE OF OHIO (SCOO)

### This Week's Precipitation





Generated 4/1/2020 at HPRCC using provisional data.

NOAA Regional Climate Centers

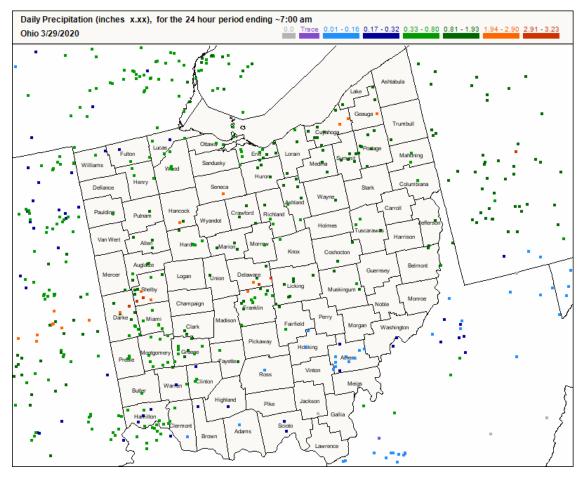






### **CoCoRaHS**

#### **Top 10 Wettest**



•			
CoCoRaHS Name	Total Precip (inches)		
Sunbury 5.7 ESE	17.90		
Reynoldsburg 1.1 ENE	17.67		
Kirkersville 3.3 N	17.10		
Granville 4.0 N	16.22		
Uhrichsville 0.7 N	16.12		
Pataskala 3.2 E	15.93		
Westerville 3.4 N	15.90		
Westerville 4.3 ESE	15.74		
Westerville 0.7 N	15.68		
Hanoverton 0.4 ENE	15.62		

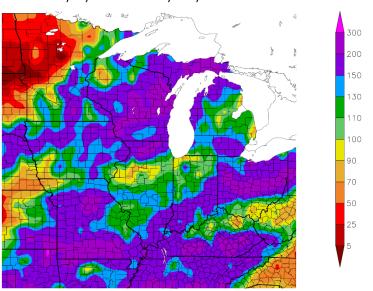
https://cocorahs.org/



# Precipitation Differences Compared to Average (1981-2010)

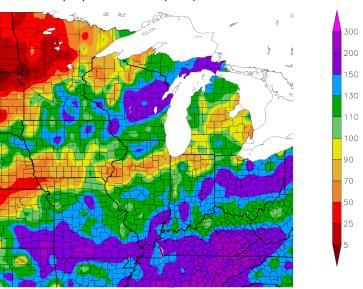
**30-Day** 

Percent of Normal Precipitation (%) 3/2/2020 - 3/31/2020



60-Day

Percent of Normal Precipitation (%) 2/1/2020 - 3/31/2020



Generated 1/1/2020 at HPRCC using provisional data.

NOM Regional Climate Centers

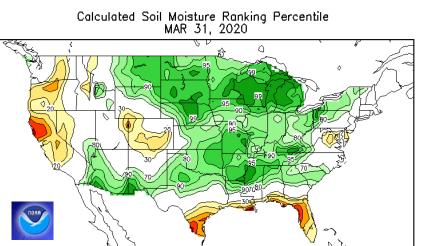
Generated 1/1/2020 at HPRCC using provisional data.

NOM Regional Climate Centers



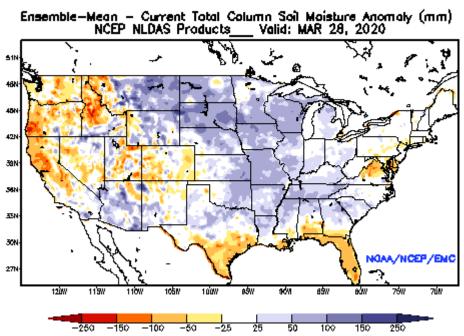


### **Soil Moisture**



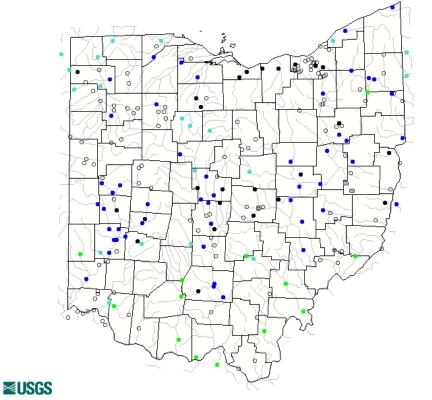
95

35N





#### 7-DAY

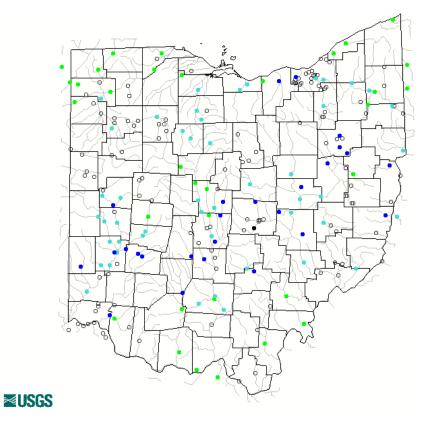


Explanation - Percentile classes							
•		•	•		•	•	0
Low	<10	10-24	25-75	76-90	>90	High	Not-ranked
	Much below normal	Below normal	Normal	Above normal	Much above normal		

Average streamflow compared to historical streamflow for the day of the year

### **USGS Streamflow**

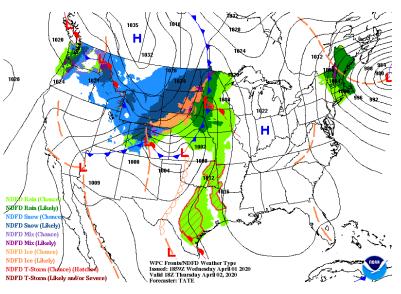


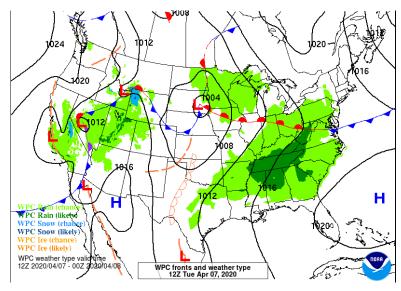




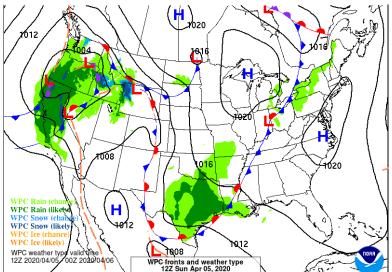


### Weather for the Week Ahead





Thursday

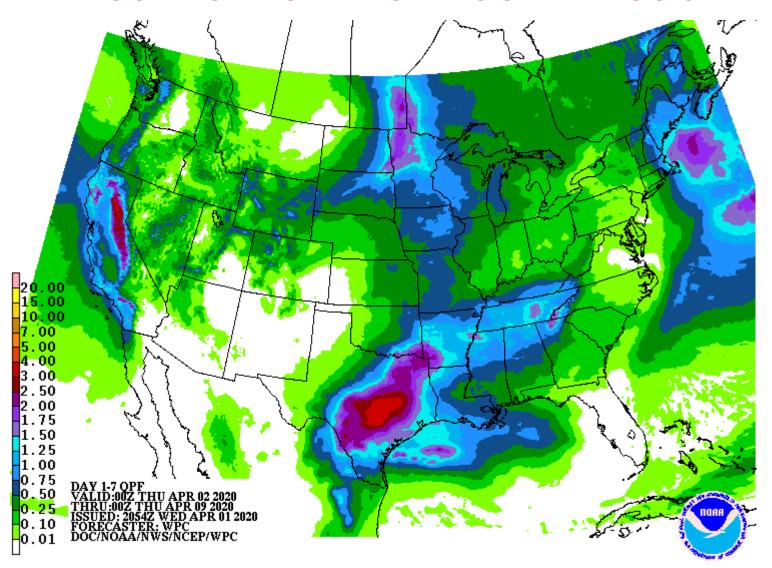


Tuesday

**Sunday** 

STATE CLIMATE OFFICE OF OHIO (SCOO)

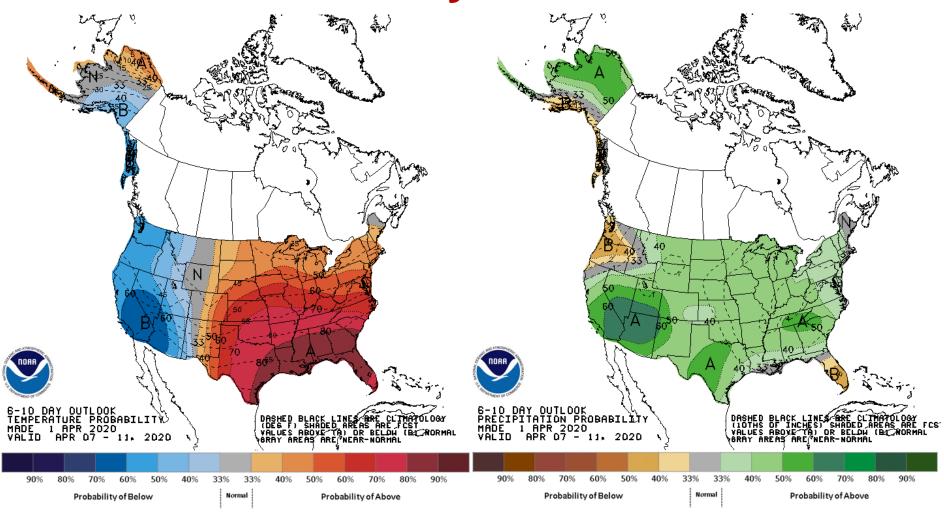
### Weather for the Week Ahead





#### STATE CLIMATE OFFICE OF OHIO (SCOO)

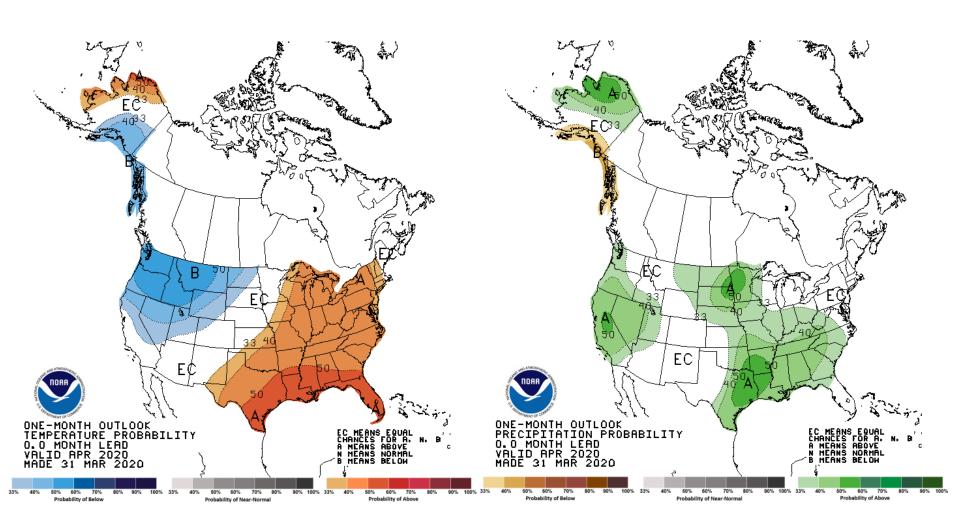
## 6-10 Day Outlook



Highs: 55-62°F; Lows: 35-41°F; Precip: 0.85-1.05" (per week)

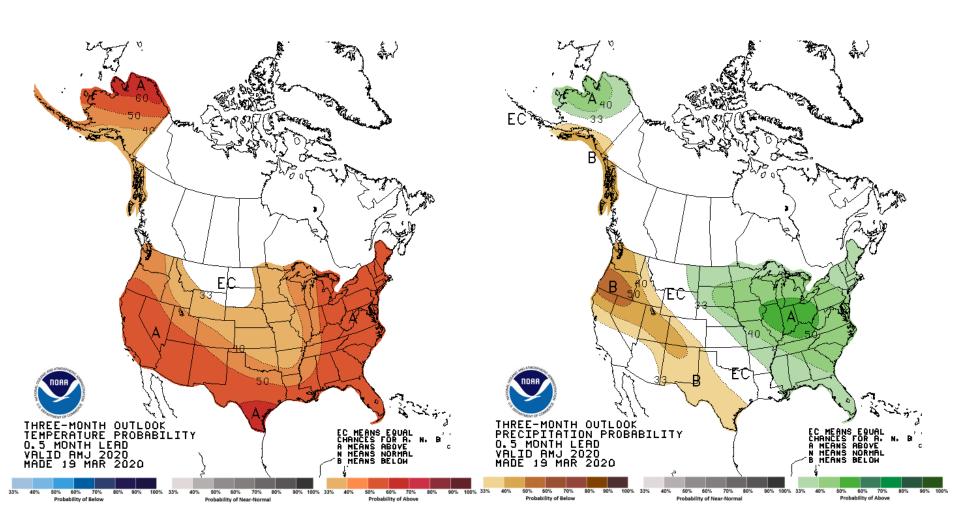


# **April Outlook**





# **April - June**





# **Summary of Conditions**



**Drought Monitor: None** 

Climate Recap: Generally warmer and wetter than average of late

Ahead: Mild temperatures likely to continue with much drier week ahead



### **Partners and Additional Information**

- SCOO's Website: <a href="https://climate.osu.edu">https://climate.osu.edu</a>
- NOAA's National Climatic Data Center: <u>www.ncdc.noaa.gov</u>
  - Monthly climate reports (U.S. & Global): www.ncdc.noaa.gov/sotc/
- NOAA's Climate Prediction Center: www.cpc.ncep.noaa.gov
- USDA Midwest Climate Hub: https://www.climatehubs.oce.usda.gov/hubs/midwest
- Climate Portal: www.climate.gov
- U.S. Drought Portal: www.drought.gov
- National Drought Mitigation Center: <a href="https://drought.unl.edu/">https://drought.unl.edu/</a>
- Midwest Regional Climate Center: <a href="https://mrcc.isws.illinois.edu">https://mrcc.isws.illinois.edu</a>
- Community Collaborative Rain Snow Hail Network (CoCoRaHS): https://cocorahs.org
- Song: "Wishful Thinking" by Dan Lebowitz